| | | Draft 11/25/14 | |
|----------|---|--|--|
| 1 | | Land Use Amendments | |
| 2 | | Zoning Ordinance | |
| 3 | | | |
| 4 | | CHAPTER 15 | |
| 5 | | | |
| 6 | | SEWER | |
| 7 | | | |
| 8 | | | |
| 9 | | Sewage Ordinance. [Originally adopted eff. 12/22/1971 under R.S.1964, | |
| 10 | | & 4353; Amended eff. 3/15/1995; Amended eff. 6/7/1995, Amended eff. | |
| 11 | 12/10/2003 a | nd Amended eff. 8/10/2007) | |
| 12 | | | |
| 13 | Section 15-1 | -4. <u>Use of Public Sewers Required</u> . | |
| 14 | | | |
| 15 | f. <u>Lots Whic</u> | h Must Connect to the Public Sewer. | |
| 16 | | | |
| 17 | | owner of any house, building or other structure used for human occupancy, | |
| 18 | - | by ment, recreational or other purpose which requires the disposal of sewage | |
| 19 | and which is located upon a lot eligible to connect to the public sewer as provided | | |
| 20 | above, shall at the owner's expense connect its sewer facility directly to the public | | |
| 21 22 | Sewei | r, in accordance with the provisions of this ordinance, unless: | |
| 22 | (1) | such house, building or other structure is located more than one hundred | |
| 24 | (1) | fifty (150) feet from the public sewer line; or | |
| 25 | | inty (150) feet nom the public sewer line, of | |
| 26 | (2) | such house, building or other structure has as of the effective date of this | |
| 27 | (-) | ordinance disposed of its sewage by a private subsurface sewage disposal | |
| 28 | | system, and such owner has filed with the local plumbing inspector a | |
| 29 | | certification by an authorized soils evaluator that the private subsurface | |
| 30 | | sewage disposal system is not malfunctioning. Such certification shall be | |
| 31 | | presumed valid and accurate but shall not bind the Town or local | |
| 32 | | plumbing inspector in regard to compliance with private sewage | |
| 33 | | requirements set forth elsewhere in this ordinance, the State Plumbing | |
| 34 | | Code, or as otherwise applicable. | |
| 35 | | | |
| 36 | (3) | such house, building, or other structure is located in the Town Center | |
| 37 | | Zone as of June 7, 1995 and is in compliance with paragraph (2) above | |
| 38 | | with regard to an existing private subsurface sewage disposal system. | |
| 39 | | Connection to the public sewer shall not be required for a change of use or | |
| 40 | | addition to an existing house, building or other structure located in the | |
| 41 | | Town Center Zone, subject to compliance with the sewage requirements | |
| 42 | | set forth elsewhere in this ordinance, the State Plumbing Code, or as | |
| 43 | | otherwise applicable. [Amended Eff. 6/7/1995] | |
| 44 | | For the number of coloristic - the set $\frac{1}{2}$ (150) (. (| |
| 45 46 | m 00000 m 0000 | For the purpose of calculating the one hundred fifty (150) foot | |
| 46 47 | measurement set forth in Sub-paragraph 1 above, the measurement shall be made (i) from the end of any stub provided by the Town, otherwise from the public sewer line, (ii) to a | | |
| 4/ | the end of an | | |
| | | 1 | |

1 point on the building foundation other than the foundation for any garage or other

2 attached accessory building unless it contains a toilet or sink, or contains other facilities

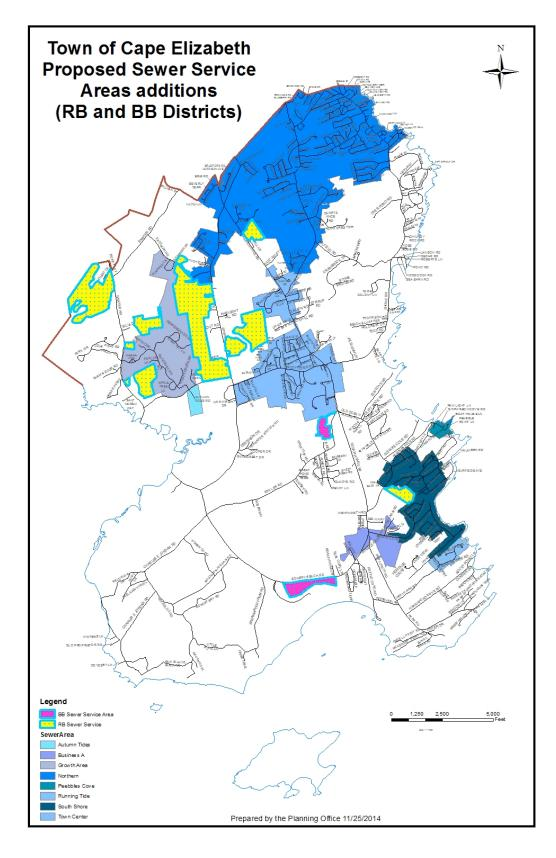
3 regularly generating sewage, (iii) by the shortest route passing through the property in

4 which the owner has the right to install, use and maintain a building sewer. [Added eff.

5 9/27/1978, Revised eff. 8/13/1986]

6

7



| | Draft 11/25/14 |
|----|--|
| 1 | CHAPTER 16 |
| 2 | SUBDIVISION ORDINANCE |
| 3 | |
| 4 | Sec. 16-3-1. Subdivision Review Standards. A subdivision shall meet all of the |
| 5 | following standards of review, as determined by the Planning Board. |
| 6 | (t) Open Space Impact Fee |
| 7 | |
| 8 | 1. <u>Purpose</u> . In order to accommodate the expected needs of the subdivision for open |
| 9 | space and recreational areas without diminishing the community standard of |
| 10 | public open space, the applicant shall be required to donate land with legal public |
| 11 | access or otherwise conserved with a public benefit or a cash contribution in lieu |
| 12 | of actual land dedication, or a combination of the above, at the option of the |
| 13 | Planning Board and with the advice of the Conservation Commission. When a |
| 14 | subdivision is designed in compliance with Sec. 19-7-2, Open Space Zoning, the |
| 15 | open space conserved shall be deemed to satisfy the Open Space Impact Fee. |
| 16 | |

| Draft 11/25/14 |
|---|
| CHAPTER 19 |
| ZONING ORDINANCE |
| SEC. 19-1-3. DEFINITIONS |
| Multifamily: A building containing 2 or more dwelling units (excepting accessory dwelling units), or a mixed use building containing 1 or more dwelling units. (Effective February 12, 2005) |
| Multiplex Housing: Multiplex housing is housing containing two (2) or more attached dwelling units, each of which has independent outside access. Multiple units may be arranged in a variety of configurations including side by side and/or back to back. A multiplex should have the look of large, closely spaced, single-family detached units with the essential feature being the small number of units attached in one building. Each individual building may contain no more than five (5) units with an average of not more than four (4) units per building for the entire project, except that the maximum and average number of units per building shall not apply in the Town Center District. (Revised effective December 10, 2003) |
| SEC. 19-4-3. NONCONFORMANCE OUTSIDE OF SHORELAND AND RESOURCE PROTECTION DISTRICTS |
| The following provisions shall govern the use and modification of nonconforming lots, structures, and uses in all areas of the Town that are not located within a Shoreland Performance Overlay District or a Resource Protection District. Nonconformities within the Shoreland Performance Overlay District shall be governed by the provisions of Sec. 19-4-4, Nonconformance Within the Shoreland Protection Overlay District, and nonconformities in the Resource Protection Districts (RP1-CW, RP1-CW Buffer Overlay, RP2-WP, and RP3-F) shall be governed by the provisions of Sec. 19-4-5, Nonconformance Within the Resource Protection Districts. |
| A. Nonconforming Lots |
| The following provisions shall govern the development of lots that are nonconforming because they do not meet the minimum lot area, net lot area per dwelling unit, minimum street frontage, or similar requirement of the district within which they are located. Lots which do not meet the minimum street frontage requirement shall comply with Sec. 19-7- |

- Vacant Nonconforming Lots 1.

9, Private Access Provisions.

a. Vacant nonconforming lots may be built upon in conformance with the provisions of the district in which they are located even though the lots do not meet the minimum lot area, net lot area per dwelling unit, street frontage, or similar requirements as long as the requirements of the chart below are met. (Effective August 11, 1999 and revised effective July 4, 2001)

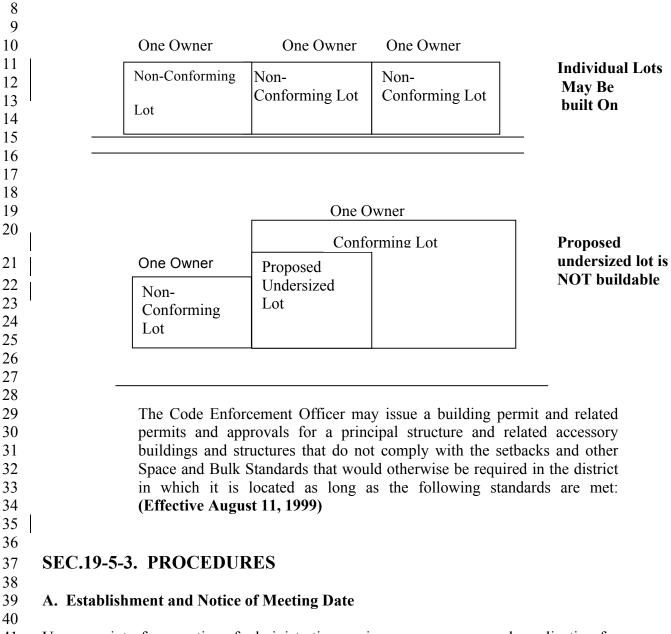
1 2

3

4

5

6 7



41 Upon receipt of any notice of administrative, variance, or sewer appeal, application for 42 conditional use, or application for a setback reduction, the Code Enforcement Officer 43 shall forthwith notify the Chair of the Board, who shall establish the date of the meeting 44 at which the application will be considered based upon the submission deadlines for the 45 regular meetings of the Board. The Code Enforcement Officer shall give notice of such

1 public hearing in accordance with Sec. 16-2-1(b) 16-2-4(a)(7) of the Subdivision

Ordinance, except that a legal notice shall be published once in a newspaper. (Effective
 August 11, 1999)

4 5

6 7

SEC. 19-6-1. RESIDENCE A DISTRICT (RA)

A. Purpose

8 9

10 The Residence A District includes lands that are outside of the built-up areas of Cape 11 Elizabeth, lands to which public sewer lines are not expected to be extended in the near 12 future, and large tracts suitable for farming, woodland production, and wildlife habitat. 13 The purpose of this district is to allow residential development that is compatible with the 14 character, scenic value, and traditional uses of rural lands and that does not impose an 15 undue burden on the provision of municipal services.

- 17 **B.** Permitted Uses
- 18 19

16

2. The following residential uses:

20 21

22 23

24

- a. Single family dwelling
 - b. Manufactured housing on an individual lot
- c. Multiplex housing
- d. Eldercare facility, subject to the provisions of Sec. 19-7-6, Eldercare Facility Standards

| ΓΑΡΕΑ |
|--|
| 200,000 sq. ft. (4.6 acres) |
| <u>+10-5</u> acres |
| 10 acres |
| 150 acres (Effective February 12, 2003) |
| 20,000sq. ft. |
| 80,000 sq. ft. |
| LING UNITS PER AREA |
| 1 unit per 66,000 sq. ft. of net residential area |
| |

| | Draft 11/25/14 |
|---|--|
| (2) In subdivisions | 1 unit per 80,000 sq. ft. of net residential area |
| (3) In subdivisions that conform to Sec. 19-7-2, Open Space Zoning | 1 unit per 66,000 sq. ft. of net residential area |
| (4) In eldercare facilities | 1 unit per 6,000 sq. ft. or 1 bed per 3,500 sq. ft. of net residential area, whichever is less |
| (5) Other housing | 1 unit per 80,000 sq. ft. of gross lot area |
| MINIMUM SET | ГВАСКЅ |
| (1) All uses unless otherwise specified | |
| (a) Side yard setback | 30 ft. |
| | The side yard setback may be reduced in accordance with Sec. 19-4-3.A.2, Developed Nonconforming Lots. (Effective August 11, 1999) |
| (b) Rear yard setback | 30 ft. The rear yard setback may be reduced in accordance with Sec. 19-4-3.A.2, Developed Nonconforming Lots. (Effective August 11, 1999) |
| © Front yard setback | The front yard setbacks set forth below may be reduced, only on roads which are not classified arterial, to the average setback of the two principal structures fronting on the same road in closest proximity to the site of the proposed structure, but any structure must be at least 20 feet from the right-of-way. |
| - Arterial street | 50 ft. |
| - Collector, rural connector, and feeder streets | 40 ft. |
| - Local and private streets | 30 ft. |
| (2) Multiplex housing and eldercare facilities | |
| (a) From property line | 75 ft. |

| 1 | (5) Open Space Zoning Subdivisions | |
|--------|------------------------------------|--------|
| 2 3 | (See Sec. 19-7-2) | |
| 4 | (a) Side yard setback | 20 ft. |
| 5 6 | (b) Rear yard setback | 20 ft. |
| 7 | (b) Keal yard selback | 20 II. |
| 8 | (c) Front yard setback | 20 ft. |
| 9 | | |

SEC. 19-6-2. RESIDENCE B DISTRICT (RB)

11

12 **A. Purpose** 13

14 The Residence B District is differentiated from the Residence A District in that 15 subdivisions in Residence B are required to be laid out according to the principles of 16 open space zoning, as described in Sec. 19-7-2, Open Space Zoning. The Residence B 17 District includes lands outside of the built-up parts of Town where the Comprehensive 18 Plan indicates growth can and should be accommodated as a result of soils suitable for 19 individual or common septic systems or the extension of public sewer lines. The purpose 20 of this district is to allow a significant portion of the Town's anticipated residential 21 growth to occur in these areas, in a manner that preserves the character of rural lands, 22 promotes healthy neighborhoods, offers flexibility in design, and minimizes the costs of 23 municipal services.

24 25

B. Permitted Uses

26 27

2.

The following residential uses:

28 29

30

a. Single family dwelling

- b. Manufactured housing on an individual lot
- 31 c. Multiplex housing

Standards

- 32 d. Eldercare facility, subject to the provisions of Sec. 19-7-6, Eldercare Facility
 33 Standards
- 34 35 E.
- 36

37 2. The following Space and Bulk Standards shall apply:

38

a. Lots that are part of residential subdivisions approved by the Planning Board after
June 4, 1997, shall comply with the terms of Sec. 19-7-2, Open Space Zoning, except that
subdivisions for which completed applications have been submitted to the Planning
Board prior to June 4, 1997, shall be subject to the regulations in effect at the time of
their submission.

44

MINIMUM LOT AREA

| | Draft 11/25/14 |
|--|--|
| (1) Eldercare facilities | 5 acres |
| (2) Wind energy systems | 20,000 sq. ft. (Effective October 8, 2008) |
| (3) Other uses | 80,000 sq. ft. |
| MAXIMUM NUMBER OF DWEI | LLING UNITS PER AREA |
| (1) In eldercare facilities | 1 unit per 3,500 sq. ft. or 1 bed per 2,500 sq. ft. of net residential area, whichever is less |
| (2) Other uses | 1 unit per 80,000 sq. ft. of gross lot area |
| MINIMUM STREET | FRONTAGE |
| (1) All uses | 125 ft. |
| MINIMUM SET | TBACKS |
| (1) All uses unless otherwise specified | |
| (a) Side yard setback | 30 ft. |
| | The side yard setback may be reduced in accordance with Sec. 19-4-3.A.2, Developed Nonconforming Lots. (Effective August 11, 1999) |
| (b) Rear yard setback | 30 ft. The rear yard setback may be reduced in accordance with Sec. 19-4-3.A.2, Developed Nonconforming Lots. (Effective August 11, 1999) |
| (c) Front yard setback | The front yard setbacks set forth below may be reduced, only on roads which are not classified arterial, to the average setback of the two principal structures fronting on the same road in closest proximity to the site of the proposed structure, but any structure must be at least 20 feet from the right-of-way. |
| - Arterial street | 50 ft. |
| - Collector, rural connector, and feeder streets | 40 ft. |
| - Local and private streets | 30 ft. |

| | Draft 11/25/14 |
|--|---|
| (d) Limit on parking within the front yard | A nonresidential use shall not locate its required off-street parking within the front yard setback |
| (2) Multiplex housing and eldercare facilities | |
| (a) From property line | 75 ft. |

SEC. 19-6-3. RESIDENCE C DISTRICT (RC)

2 3 4

5

1

A. Purpose

6 The Residence C District includes lands that are within the built-up areas of Cape 7 Elizabeth, are sewered or can be easily served by public sewer, are identified in the 8 Comprehensive Plan as part of the Town's growth areas, are not presently in agricultural 9 or woodland uses, and are not considered to be valuable, large-scale open space with 10 valued scenery or wildlife habitat. The purpose of the district is to provide for areas of 11 compact development that can foster cohesive neighborhoods that are close to 12 community services.

- 14 **B.** Permitted Uses
- *1516 2. The following residential uses:*
- 17 18

22

25

26

13

a. Single family dwelling

- 19 b. Manufactured housing on an individual lot
- 20 c. Manufactured housing park, subject to the provisions of Sec. 19-7-7, 21 Manufactured Housing Parks
 - d. Multiplex housing
- e. Eldercare facility, subject to the provisions of Sec. 19-7-6, Eldercare
 Facility Standards
 - f. Rooming or boarding home

27 E. Standards

28 29

2. The following Space and Bulk Standards shall apply:

| MINIMUM LOT AREA | |
|--|---|
| (1) Boat repair facility for commercial purposes | 200,000 sq. ft. (4.6 acres) |
| (2) Multiplex housing | <u>5-3</u> acres |
| (3) Eldercare facilities | 5 acres |
| (4) Wind energy systems | 20,000 sq. ft. (Effective October 8, 2008) |

| (5) Others | 20,000 sq. ft. |
|--|---|
| MAXIMUM NUMBER OF DWE | LLING UNITS PER AREA |
| (1) Multiplex housing | 1 unit per 15,000 sq. ft. of net residential area |
| (2) In subdivisions | 1 unit per 20,000 sq. ft. of net residential area |
| (3) In subdivisions that conform to Sec. 19-7- 2, Open Space Zoning | 1 unit per 15,000 sq. ft. of net residential area |
| (4) A single-family home on a lot that is not part of a subdivision | 1 unit per 20,000 sq. ft. of gross lot area |
| (5) In eldercare facilities | 1 unit per 2,500 sq. ft. or 1 bed per 2,100 sq. ft. of net residential area (Effective May 9, 2007) |
| (6) Rooming or boarding home | 1 bed per 5,000 sq. ft. of gross lot area |
| (7) Other housing | 1 unit per 20,000 sq. ft. of gross lot area |
| MAXIMUM NUMBER OF BED A | |
| Bed and Breakfast Guest Room | 1 room per 5,000 sq. ft of gross lot area |
| MINIMUM STREET | |
| (1) Bed and Breakfast | 100 ft. on Shore Road or Route 77 |
| (2) All uses | 100 ft. |
| MINIMUM SET | FBACKS |
| (1) All uses unless otherwise specified | |
| (a) Side yard setback | 20 ft. |
| | The side yard setback may be reduced in accordance with Sec. 19-4-3.A.2, Developed Nonconforming Lots. (Effective August 11, 1999) |
| (b) Rear yard setback | 20 ft. The rear yard setback may be reduced in accordance with Sec. 19-4-3.A.2, Developed Nonconforming Lots. (Effective August 11, 1999) |

| setbacks set forth below ed, only on roads which ssified arterial, to the ck of the two principal ting on the same road in imity to the site of the cture, but any structure et 20 feet from the right- of-way. |
|---|
| 40 ft. |
| 40 ft. |
| 30 ft. |
| 20 ft. |
| |
| 75 ft. |
| - |

15 ft.

15 ft.

20 ft.

1

(c) Front yard setback

(See Sec. 19-7-2)

(a) Side yard setback

(b) Rear yard setback

Purpose

10 11

12

SEC. 19-6-4. TOWN CENTER DISTRICT (TC)

13 **A.** 14

The purpose of this district is to encourage an identifiable Town Center that includes a village feeling, mixed retail and residential uses to serve residents, an environment inviting to pedestrians, a common meeting place, visual cohesiveness and enrichment and linkages to the Town's open space and nearby school campus. The Town Center District boundaries reflect the prevalence of public buildings and commercial uses and the historic compactness of development. The Town Center District requirements are tailored to the unique characteristics of the Cape Elizabeth Town Center.

22

In the center of the Town Center District, there exists a unique compactness of development exemplified by smaller lot sizes and existing structures with compatible space and bulk massing and architectural features. This area shall be designated the Town Center Core Subdistrict. All the requirements of the Town Center District shall

٦

apply in the core subdistrict, except where standards specific to the Town Center Core 1 2 Subdistrict are established.

| 3 | | |
|----|----|--|
| 4 | В. | Permitted Uses |
| 5 | | |
| 6 | 2. | The following residential uses: |
| 7 | | |
| 8 | | a. Single family dwelling |
| 9 | | b. Bed and breakfast |
| 10 | | c. Multifamily dwelling unit |
| 11 | | d. Congregate housing, subject to the provisions of Sec. 19-7-6, Eldercare |
| 12 | | Facility Standards |
| 13 | e. | Rooming or boarding home |
| 14 | | |
| 15 | D. | Standards |
| 16 | | |
| 17 | 2. | The following Space and Bulk Standards shall apply: |

18

2. The following Space and Bulk Standards shall apply:

| MINIMUM LOT AREA | | | |
|---|--|--|--|
| (1a)Single family dwelling unit | 80,000 sq. ft. | | |
| (1b) Single family dwelling unit in the Town Center Core Subdistrict | 10,000 sq. ft. | | |
| (2) Multifamily dwelling unit | 7,500 sq. ft. | | |
| (3) Wind energy systems | 20,000 sq. ft (Effective October 8, 2008) | | |
| (4) Other uses | None | | |
| MAXIMUM NUMBER OF DW | ELLING UNITS PER AREA | | |
| (1) Multifamily housing in a mixed use building | 1 unit per 3,000 sq. ft. of gross lot area | | |
| (2) Rooming or boarding home | 1 bed per 5,000 sq. ft. of gross lot area | | |

19

20 SEC. 19-6-5. BUSINESS DISTRICT A (BA)

21

22 A. Purpose

23

The Business A District is comprised of neighborhood business districts in which the 24 business uses are geared to the needs of nearby residents rather than a large scale, 25 regional destination center. The district requirements seek to promote (i) business 26

1 vitality, (ii) pedestrian connectivity between the business district and the adjacent 2 residential areas, (iii) a mix of commercial and housing uses, (iv) high quality design that is pedestrian friendly, compatible with, and protects the integrity of the adjacent 3 4 residential neighborhood, and (v) an efficient use of the land within the district for business uses. The Business A district regulations recognize that the BA District in the 5 Sore Road area and the BA District in the Ocean House Road area are individually 6 7 distinctive and may require different treatments, which are specified herein. (Effective 8 July 8, 2009)

9 10

B.

Permitted Uses

11 12

13 14

15

16

19

20

2. The following residential uses:

- a. Single family detached dwelling existing as of April 1, 2008 (Effective July 8, 2009)
- b. Multifamily dwelling units (Effective July 8, 2009)
- c. Congregate housing, subject to the provisions of Sec. 19-7-6. Eldercare
 Facility Standards (Effective July 8, 2009)
 - d. Rooming or boarding home
 - **MINIMUM LOT AREA** (1) Single family dwelling unit 80,000 sq. ft. i. adjacent to the RA District ii. adjacent to the RC District 20,000 sq. ft. (Effective July 8, 2009) (2) Multifamily dwelling unit 15,000 sq. ft. (3) Wind energy systems 20,000sg. ft (Effective October 8, 2008) (4) Other uses None **MAXIMUM NUMBER OF DWELLING UNITS PER AREA** (1) Multifamily housing in a mixed use 1 unit per 7,500 sq. ft. building or multiplex housing of net residential area (Effective July 8, 2009) (2) Rooming or boarding home 1 bed per 5,000 sq. ft. of gross lot area

21 22

23

24

SEC. 19-6-9. RESOURCE PROTECTION DISTRICTS

(RP1-CW, RP1-CW Buffer Overlay, RP2-WP, and RP3-F)

25 **D. Prohibited Uses**

1 Uses shown as prohibited uses on Table 19-6-9 and any other use not specifically listed 2 as a permitted use or a use permitted with a resource protection permit shall be prohibited 3 in the RP1-CW, RP1-CW Buffer Overlay, RP2-WP, and RP3-F Districts. 4 5 **TABLE 19-6-9** 6 7 **RP1-CW** and Use, Activity, Structure **RP2-WP** RP3-F **RP1-CW Buffer** Overlay 36. Multi-unit residential No RPP No 8 9 **SEC. 19-7-2. OPEN SPACE ZONING** 10 11 A. Applicability 12 13 1. Residence B District 14 15 The provisions of this section shall be mandatory for residential subdivisions in the Residence B District 16 17 18 2. Other Districts 19 20

In the Residence A District and Residence C District, the provisions of this section shall be optional. In such districts, notwithstanding other provisions of this Ordinance, the Planning Board in reviewing and approving proposed residential subdivisions may modify provisions relating to space and bulk, including but not limited to increasing setbacks, to permit innovative approaches to housing and environmental design in accordance with the standards of this Article. Such modifications of Space and Bulk Standards shall not be construed as granting variances to relieve hardship. (Revised effective December 10, 2003)

28 29

C. Dimensional Standards

30

The average size of the individual lots shall be smaller than that required in the district in which the cluster development is located and the balance of the required area shall be reserved as open space. The lots and open space shall conform to the following Space and Bulk Standards:

35 36

1. Density

The overall density of the subdivision shall not exceed the density requirements of the district in which it is located as shown in the chart below. In the event that a subdivision is located in more than one zoning district, the overall density of the subdivision shall not exceed the combination of the density requirements of the districts in which the subdivision is located. For example, if a subdivision has 660,000 square feet of net residential area in the RA District and 150,000 square feet in the RC District (with public sewerage) then the overall density shall not exceed 20 units. *(Effective February 12, 2003)*

| District | Maximum Density of Residential Development | | |
|----------|---|---|--|
| | Single Family | Multiplex | |
| RA | 1 unit per 66,000 sq. ft. of net residential area | 1 unit per 66,000 sq. ft. of net residential area | |
| RB | 1 unit per 60,000 sq. ft. of net residential area with on-site sewerage disposal | 1 unit per 60,000 sq. ft. of net residential area with on-site sewage disposal | |
| | 1 unit per- <u>30,000 20,000</u> sq. ft. of net residential area with public sewerage | 1 unit per 30,000 <u>20,000</u> sq. ft. of net residential area with public sewerage | |
| RC | 1 unit per 15,000 sq. ft. of net residential area | 1 unit per 15,000 sq. ft. of net residential area | |

2. Minimum Lot Size

Each lot within the subdivision shall contain at least the following area:

| | Minimum Lot Size | | |
|----|--|--|--|
| | With On-site Sewage Disposal | With Public Sewerage | |
| RA | 30,000 sq. ft. of net residential area | 30,000 sq. ft. of net residential area | |
| RB | 20,000 sq. ft. of net residential area | 10,000 sq. ft. of net residential area | |
| RC | NA | 7,500 sq. ft. of net residential area | |

3. Average Lot Size

Lots and/or dwelling units shall be laid out so that the average lot size is not more than sixty percent (60%) of the maximum density set forth in Sec. 19-7-2.C.1 above in the RA and RC Districts and not more than fifty percent (50%) of the maximum density in the RB District.

1718 4. Open Space

At least forty percent (40%) of the gross acreage shall remain as open space outside of the lots and not otherwise assigned to individual dwelling units. In the <u>RB District, where the development will be served by public sewer, at least forty-</u> five (45%) of the gross acreage shall remain as open space outside of the lots and not otherwise assigned to individual dwelling units. At least one third of this required open space shall be land that is usable as determined by applying the criteria of the net residential area definition. [For example, if a parcel consists of one hundred twenty (120) acres, at least forty-eight (48) acres shall be kept as open space. Of this forty-eight (48) acres, at least sixteen (16) acres shall be usable applying the criteria of the net residential area definition.]

D. <u>Open Space</u> Design Standards

1

2

3

4

5

6 7

8

9

10

11 12

13

18

19 20

21

22 23

24

25

26

27

28 29

30 31

32

33

34

35

36

37

38

39 40

41

42

In addition to other standards of this Ordinance and of the Town's Subdivision
Ordinance, the following design standards shall apply. to developments under this
section.

<u>1e. Open Space Layout</u>

The land within the subdivision to be preserved as open space shall be designed in accordance with the following standards.

a. Contiguous land. To the greatest extent possible, open space shall be conserved in large, contiguous blocks. Narrow strips of open space (for example, extended strips of open space of less than fifty (50) feet in width) shall not be included in the open space design unless they provide public access connectors to nearby public open space (which includes lands and/or greenbelt trails), wildlife corridors or links to neighborhoods that would benefit from use of the open space to be preserved.

b. Connectivity. Where public open space is located in close proximity to the subdivision, open space shall be laid out to concentrate land to be preserved adjacent to or near existing public open space. Access for lots/units in the development shall be provided to land to be preserved as open space. Greenbelt trail connections to existing public open space and land to be preserved shall also be provided where appropriate. in a manner that maximizes the amount of contiguous, usable area for agriculture or woodlot production, and outdoor recreation included as part of the required open space

f. in a manner that each house lot has direct access to the open space without having to cross another's house lot.

- 4321. Priorities for Location of Lots and Open Space Preservation Priorities44
- 45
 46
 46 The land within the subdivision to be preserved as open space shall be determined using the following priorities, in the order that they appear. When the amount of

| | | | Draft 11/25/14 | | |
|----|--|--|---|--|--|
| 1 | | land t | hat qualifies as a priority exceeds the amount required to be preserved under | | |
| 2 | Sec. 19-7-2 (C)(4), Open Space Zoning, the lower priority open space lands may | | | | |
| 3 | be included in the developed portion of the property. The Planning Board shall | | | | |
| 4 | | find that individual building lots or building locations are laid out to achieve the | | | |
| 5 | | | ving objectives, as applicable. Where the Planning Board finds that | | |
| 6 | | | tives conflict, the objectives shall be achieved in the order listed: | | |
| | | object | tives commet, the objectives shall be demeved in the order listed. | | |
| 7 | 1 | | | | |
| 8 | | a. | on soils suitable for subsurface wastewater disposal where on-site | | |
| 9 | | | wastewater disposal is to be used | | |
| 10 | | | | | |
| 11 | | b. | Wetlands/environmentally sensitive areas/wildlife habitat. Iin a manner | | |
| 12 | | | that preserves as part of the required open space environmentally sensitive | | |
| 13 | | | areas, such as wetlands, steep slopes (as included in the computation of net | | |
| 14 | | | residential area), flood plains, and wildlife habitat rated by the Maine | | |
| 15 | | | Department of Inland Fisheries and Wildlife as high value, and unique | | |
| 16 | | | natural features | | |
| | | | Haturai icatures | | |
| 17 | 1 | 1 | | | |
| 18 | | <u>b.</u> | Agriculture. In a manner that preserves active agricultural fields as | | |
| 19 | | | identified in the Future Open Space Preservation (FOSP) report, and as | | |
| 20 | | subsequently amended by the Town Council. | | | |
| 21 | | | | | |
| 22 | | c. | Greenbelt and Recreation area. In a manner that preserves and promotes | | |
| 23 | | | connectivity of the Cape Elizabeth greenbelt townwide. | | |
| 24 | | | <u>conneed (h) of the cupe Enhadedh greencent to whithde.</u> | | |
| 25 | | <u>d</u> e. | Scenic character. Iin a manner that preserves visual resources identified in | | |
| 26 | | <u>u</u> e. | | | |
| | | | An Assessment of the Visual Resources of Cape Elizabeth, Maine | | |
| 27 | | | (February 19, 1989), a copy of which is on file with the Town Clerk | | |
| 28 | I | | | | |
| 29 | | d. | in a manner that preserves or allows the establishment of a vegetated | | |
| 30 | | | buffer to serve as an effective visual screen from adjacent properties | | |
| 31 | | | | | |
| 32 | | | | | |
| 33 | 3-2. | <u>Perm</u> | <u>anent Common</u> Open Space <u>Preservation</u> | | |
| 34 | | | | | |
| 35 | The land in the subdivision to be preserved as open space shall be permanently | | | | |
| 36 | preserved, and meet the following standards. | | | | |
| 37 | | <u>preser</u> | ved, and meet the following standards. | | |
| 38 | | 0 | Restricted activities. Activities on the open space shall be restricted to | | |
| | | a. | | | |
| 39 | | | preserve the open space from future development. | | |
| 40 | | | | | |
| 41 | | | No principal residential, commercial or other buildings shall be | | |
| 42 | | | constructed on the preserved open space. Structures related to the | | |
| 43 | | | preservation priorities in Sec. 19-7-2 (D) (2) may be allowed. For | | |
| 44 | | | example, open space preserved as a (i) wetlands/environmentally sensitive | | |
| 45 | | | areas/wildlife habitat priority may include viewing platforms, nature | | |
| 46 | observation shelters, or boardwalk and bridge structures; (ii) agriculture | | | | |
| .0 | l | | coorration shorters, or couramant and orrage structures, (if) agriculture | | |

| | | Draft 11/25/14 |
|----------|---------------|---|
| 1 | | the open space priorities. The common open space shall be controlled by |
| 2 | | one (1) or more of the following methods: |
| 3 | (1) | |
| 4 | | Town; |
| 5 | | |
| 6 | (2) | common ownership by the owners of the units within the project with a |
| 7 | (-) | conservation easement granted to the Town, subject to acceptance by the |
| 8 | | Town, or recognized conservation organization; |
| 9 | | Town, of recognized conservation of gamzation, |
| 10 | (3) | common ownership by the owners of units within the project; |
| 11 | | common ownership by the owners of units within the project, |
| 12 | (A) | transfer, with permanent restrictions, to a land trust or other recognized |
| 12 | (4) | |
| | | conservation organization; and/or |
| 14 | (5) | |
| 15 | (5) | ownership by a private party for agricultural or other natural resource use |
| 16 | | provided that permanent restrictions are in place to provide for its |
| 17 | | continued use for this purpose. |
| 18 | 1 | |
| 19 | с. | Maintenance: If the land in the subdivision to be preserved as open space |
| 20 | | shall not be deeded to the Town of Cape Elizabeth, documentation shall be |
| 21 | | submitted describing the responsible party and methods to be employed to |
| 22 | | maintain the open space as described in the documentation. Any |
| 23 | | subdivision proposed under this section shall specify the ownership, use, |
| 24 | | management, and person responsible for maintenance of all common areas |
| 25 | | and facilities. The Planning Board shall approve the arrangements for the |
| 26 | | ownership, control, and maintenance of the common open space in |
| 27 | | accordance with the standards of subsections a. and b. above as part of the |
| 28 | | approval of a final subdivision plan. No changes in the use or |
| 29 | | management of common open space not owned by the Town shall be |
| 30 | | made without Planning Board approval and a note shall be provided on the |
| 31 | | approved subdivision plan to this effect. |
| 32 | | |
| 33 | d. | Any common open space or facility not retained by a private owner shall |
| 34 | | be maintained by a developer or homeowners' association unless and until |
| 35 | | it is transferred in its entirety to the Town or a recognized conservation |
| 36 | | organization, and until the transfer actually is completed. The formation |
| 37 | | and incorporation by the developer of a homeowners' association, if one is |
| 38 | | proposed, shall be accomplished prior to final subdivision approval. |
| 39 | | Covenants for mandatory membership in the association shall be approved |
| 40 | | by the Planning Board and included in the deed restrictions for each lot or |
| 41 | | unit. The association's documents shall specify that: |
| 42 | | unt. The association 5 documents shall speeny that. |
| 42 43 | (1) | The association shall have the responsibility of maintaining the common |
| 43 44 | (1) | open space and other private facilities dedicated to the use in common by |
| 44 45 | | the development's residents; |
| 45 46 | | |
| 40 | l | |

(2) The association shall levy annual charges against all property owners to defray the expenses, if any, connected with maintenance of the common open spaces and facilities; and

(3) The developer shall maintain control of common open spaces and facilities and be responsible for their maintenance until at least fifty-one percent (51%) of the development's lots or units have been completed and sold, with evidence of such completion and sales submitted to and approved by the Planning Board.

10 SEC. 19-7-3. TRANSFER OF DEVELOPMENT RIGHTS

11 12

13

19

20 21

22

23 24

25

26

27 28

29

30

31

32

33 34

35

36

1

2

3

4 5

6 7

8

9

A. Applicability

The Planning Board may approve residential developments in the Residence A District that exceed the density standards of Sec. 19-6-1.E, Standards, due to the transfer of development rights, provided that the development conforms to all of the following criteria:

- *1.* The development is consistent with the comprehensive plan;
- 2. The development conforms to the requirements set forth in Sec. 19-7-3.B, Standards;
- The parcel proposed for development is not designated as a <u>TDR sending transfer</u> zone <u>on the Transfer of Development Rights map.under the provisions of Sec. 19-</u> 7-3.C, <u>Transfer Zone</u>;
- 4. Development rights equal to the increase in density will be transferred from a lot or lots within the Transfer Zone through conservation easements on land meeting the requirements of Sec. 19-7-3.D, Easement Reservation, that have been approved by the Planning Board and have received preliminary approval by the Town Council.
 - 5. The proposed development will be a clustered development in accordance with Sec. 19-7-2, Open Space Zoning.
- 37 B. Standards

The Planning Board may approve residential developments utilizing transferred development rights that conform with the following requirements provided that the applicant has transferred the appropriate number of development rights to support the increased density from land located within a transfer zone in accordance with Sec. 19-7-3.D., Easement Reservation.

44

MINIMUM <u>RECEIVING</u> LOT AREA

| | | Draft 11/25/14 |
|--------------------------------|--|--|
| (1) | All residential uses involving transfers of development rights | <u>5</u> 10 acres |
| | MAXIMUM DENSITY OF A SUBDIVISIO TRANSFER OF DEVELOPMENT | |
| (1) | Developments in the RA District connected to the public sewerage system | 1 <u>lot/</u> unit per 20,000 sq. ft. or net residential area |
| (2) | Developments in the RA District served by on-site sewage disposal when the development rights are transferred from an abutting parcel | 1 <u>lot/</u> unit per 40,000 sq. ft. o net residential area |
| (3) | Developments in the RA District served by on-site sewage disposal when the development rights are transferred from a parcel in the same ownership as the development parcel | 1 <u>lot/</u> unit per 40,000 sq. ft. o net residential area |
| (4) | Developments in the RA District served by on-site sewage disposal when the development rights are transferred from a parcel located within two thousand feet of the perimeter of the development parcel | 1 <u>lot/</u> unit per 50,000 sq. ft. o net residential area |
| (5) | Developments in the RA District served by on-site sewage disposal when the development rights are transferred from a parcel located more than two thousand feet from the perimeter of the development parcel | 1 <u>lot/</u> unit per 60,000 sq. ft. o net residential area |
| C. | <u>TDR SendingTransfer</u> Zone | |
| The tracts | elopment rights may be transferred from any parcel on the official Transfer of Development Rights map transfer zones shall be shown on the Transfer Zone Tr R) Map which shall be part of the OrdinanceThe M s of land within the RA District that are appropriate or more of the following attributes: | located within a transfer zone. ransfer of Development Rights Map shall designate parcels or |
| 1. 2. <u>recer</u> 3. | The land is identified as having greenbelt and/or real town Greenbelt Plan in the visual analysis as being of | f scenic value |

15 3. historic or archaeological significance 16 4. The land is has significant scenic, cultural and/or unique properties identified by 17 the Town Council using a public process.used for forestry purposes and is within 18 19 two hundred fifty (250) feet of public road.

1 D. Easement Reservation

2

3 The Planning Board may approve a development that exceeds the base density only if the 4 applicant provides a conservation easement(s) on land located within a TDR sending 5 zone as depicted on the Transfer of Development Rights (TDT) maptransfer zone. For each unit in the proposed development in excess of that allowed by the base RA density, 6 a conservation easement shall be provided on at least sixty-four thousand (64,000) square 7 8 feet of net residential area within a designated TDR sendingtransfer zone, except as provided in subsection F, Agricultural Transfer of Development Bonus. 9 The 10 conservation easement(s) shall be perpetual subject to the terms of Sec. 19-7-3.E, Easement Provisions 11

12 13

14

E. Easement Provisions

15 The form and conditions of each easement shall be determined by the Planning Board, and approved by the Town Council. The easement shall be recorded in the Cumberland County Registry of Deeds within ninety (90) days of the vote of approval of the development by the Planning Board and a copy provided to the Town Planner.

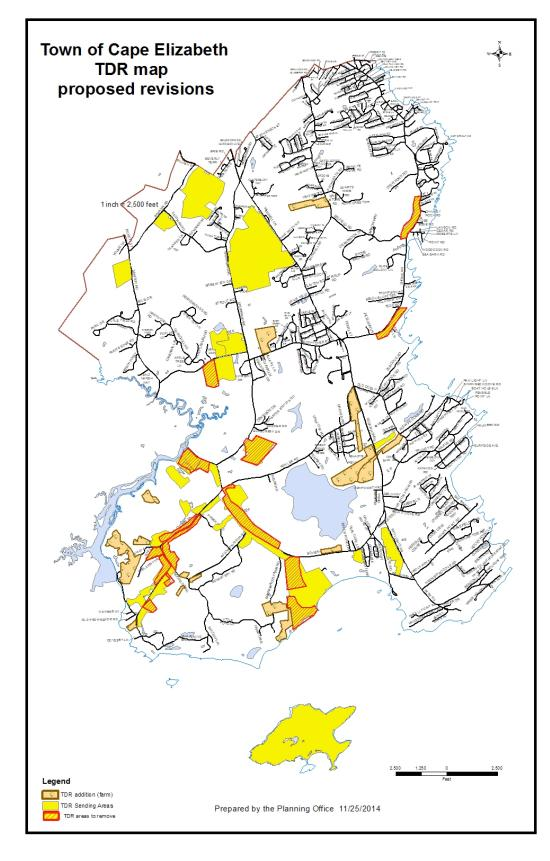
23

24 25

26

F. Agricultural Transfer of Development Bonus

Land that has been designated a TDR sending area because it is used for agricultural purposes may transfer up to 33% more development rights than the density allowed on the agricultural land. For each 1.34 development right transferred, a conservation easement shall be provided on at least sixty-four thousand (64,000) square feet of net residential area within a designated TDR sending zone. The conservation easement(s) shall be perpetual subject to the terms of Sec. 19-7-3.E, Easement Provisions.



| 1 | | | | | |
|----------|--|--|-------------|--|----------------------------------|
| 2 | SEC 1 | 19_7_8 | OFF-S | STREET PARKING (Revised effec | tive May 12 2002) |
| 3 | SEC. | l <i>)-1-</i> 0, | UTT-L | TREET TRACTICO (Revised chee | uve włag 12, 2002) |
| 4 | | a. | Residential | | |
| 5 | | | | | |
| 6 | | | (1) | Single Family Dwellings, | 2 spaces per dwelling unit |
| 7 | | | | | including manufactured |
| 8 | | | housin | lg | |
| 9 | | | | | |
| 10 | | | (2) | Two-Family Dwellings | 2 spaces per dwelling unit |
| 11 | | | | | |
| 12 | | | | | 1 11 |
| 13 | | | (3) | Multiplex housing or | 1.5 spaces per dwelling unit |
| 14 | | | with | | 1 1 1 7 7 |
| 15 | | | | multifamily dwellings | one bedroom, 1.75 spaces for |
| 16 | | | | | unit with two bedrooms, and |
| 17 | | | | | 2 spaces per unit with three |
| 18 | | | | | or more bedrooms |
| 19 20 | SEC 1 | 10 7 11 | NATIT | TIPLE PRINCIPAL BUILDINGS | ONALOT |
| 20 | SEC. | 19-/-11 | . MUL | TIPLE PRINCIPAL BUILDINGS | UN A LUI |
| 21 22 | | Ifmor | a than a | one (1) principal building is located as | no lot the lot give and location |
| 22 | | | | one (1) principal building is located or | |
| 23 24 | | | | ng shall be such that a separate lot co | |
| 24 25 | | this Ordinance could be created for each building. The potential creation of a separate lot shall be demonstrated by submitting a plan to the Code Enforcement | | | |
| 23 26 | | | | | |
| 20 27 | | Once | I SHOWI | ng how the land could be divided to o | create comonning lots. |
| 27 | SEC. | 19- | 83 | RESOURCE PROTECT | ION PERFORMANCE |
| | | - | | RESOURCE IROTECT | ION IERFORMANCE |
| 29 | SIA | NDAR | D2 | | |
| 30 | A 11 | | • 4 | | 11 1 14 4 6 11 1 |
| 31 | | | | Resource Protection Districts sha | Il comply with the following |
| 32 | periori | mance s | standarc | ls as applicable: | |
| 33 | • | D | D | to the Denne it Den and leave | |
| 34 | A. | Resou | rce Pro | otection Permit Procedures | |
| 35 | | 1 D | • | | |
| 36 37 | | 1. Rev | iew | | |
| 37 38 | | 0 | The D | lanning Doord in its review of an a | nnlightion may require a "near |
| 38 39 | c. The Planning Board in its review of an application may require a "peer review" by a professional engineer, a botanist or other relevant expert. The cost of | | | | |
| 39 40 | | | | | |
| 40 41 | all such reviews, including the cost of review by the Town Engineer, shall be taken from the application's Review Escrow Account. If a Review Escrow | | | | |
| 41 | taken from the application's Review Escrow Account. If a Review Escrow | | | | |
| 42 | Account has not been established pursuant to the provisions of other ordinances governing an aspect of the applicant's proposed activity, the Planning Board shall | | | | |
| 44 | be authorized to require an applicant for a Resource Protection permit to establish | | | | |
| 45 | | | | row Account under the terms of Sec | |
| 46 | | | | Ordinance. Any funds not disburg | |
| | | ~ ~~~~ | | inity initial into another | |

SEC. 19-8-5. EARTH MATERIALS REMOVAL STANDARDS

C. Permit Procedures (Amended effective February 14, 2002)

- 3. The Planning Board in its review of an application may require a "peer review" by a professional engineer or other relevant expert. The cost of all such review, including the cost of review by the Town Engineer, shall be taken from the application's Review Escrow Account. If a Review Escrow Account has not been established pursuant to the provisions of other ordinances governing an aspect of the applicant's proposed activity, the Planning Board shall be authorized to require an applicant for an earth materials permit to establish a Review Escrow Account under the terms of Sec. 16-2-4 (a)(1)-16-2-1(c) of the Subdivision Ordinance. Any funds not disbursed from the Review Escrow Account shall be promptly returned to the applicant upon final disposition of his or her application.
- 4. Within thirty-five (35) days following the public hearing, or such longer period as may be mutually agreeable to the Planning Board and the applicant, the Planning Board shall render its decision to approve, to approve with conditions or toe disapprove in writing, specifying the reasons therefore. Notwithstanding other provisions of this Ordnance, the applicant, or any property owner entitled to notice of the public hearing, who is aggrieved by a decision of the Planning Board under this ordinance, may appeal to the Superior Court as provided by the Maine Rules of Civil Procedure.
- 5. The Planning Board may require the applicant furnish to the Town, before the issuance of a permit, a performance guarantee in accordance with Section 16-2-6(c) 16-2-4(c)(7)(A) of the Subdivision Ordinance. The amount and the conditions shall be consistent with the purposes of this Ordinance and shall secure the proper performance of the alteration work. The amount shall be based upon the estimated cost of completing or correcting any work necessary to satisfy the conditions of the permit and the criteria of this Ordinance plus the estimated costs of preventing or correcting any damage to the subject or other property which the Planning Board considers probable or of sufficient gravity to justify the expected expense of such guarantee.

40 SEC. 19-8-12. TOWER AND ANTENNA PERFORMANCE 41 STANDARDS (Effective April 15, 2000)

2. Performance Standards

1 i. Performance Guarantee. No building permit may be issued until the 2 applicant has provided a performance guarantee to the town in accordance 3 with Sec. $16-2-6(c)\frac{16-2-4(c)(7)(a)}{2}$ Subdivision Ordinance. 4 **ARTICLE IX. SITE PLAN REVIEW** 5 6 7 **SEC. 19-9-4. REVIEW PROCEDURES** 8 9 B. **Application Review Procedures** 10 11 1. After an application has been submitted with the requisite fees, including 12 establishment of a Review Escrow Account under the terms of Sec. 16-2-1(c)16-13 2-4 (a) (1) of the Subdivision Ordinance, and after any required Zoning Board of 14 Appeals approval has been obtained, the Town Planner shall issue a dated receipt 15 to the applicant. 16 17 2. Upon certification by the Planning Board that an application is complete, the 18 Planning Board, at its discretion, may hold a public hearing. If the Planning 19 Board determines to hold a public hearing, it shall hold the hearing within thirty-20 five (35) days of the date that the application is deemed complete and shall provide public notice in accordance with Sec. $16-2-1(b)\frac{16-2-4}{(a)(7)}$ of the 21 22 Subdivision Ordinance. 23 24 The Planning Board, at its discretion, may require that a performance guarantee 3. 25 be established with the Town for the cost of site improvements. Each 26 performance guarantee shall comply with Sec. $16-2-6(c)\frac{16-2-4}{(c)(6)}$ and (7)(A)27 of the Subdivision Ordinance. An inspection fee shall be paid in accordance with 28 Sec. 16-2-6(d).16-2-6 (a). 29 30